শিদ্দ PETROSYS

SOFTWARE RELEASE NOTES

Version 2019.2.1

PETROSYS PRO

Petrosys valued-added development continues with the release of Petrosys PRO 2019.2 – a major update to Petrosys PRO – which offers new features for users – the key highlight is a new well log signature map display option.

Petrosys PRO 2019 solidifies the software's position in the production world by focusing on well data improvements. Often considered as more of an explorationist's tool kit, Petrosys PRO is widely used in production teams globally. After discussing their needs with regards to well data, we have concentrated our development on exchanging well log data and have made some major improvements to the display of well data.

The addition of Well Log Curves to our continuously expanding 'Exchange' capability will be a popular addition for many PRO users. PRO has long been able to exchange well header, tops, directional surveys and checkshot surveys between a variety of 3rd party sources and the addition of 'Well Logs' to this option makes PRO an even more proficient data management tool.

Improvements in the direct access to other data from connected G&G applications continue to be a feature of Petrosys PRO releases. PRO 2019.1 gives Petrel users improvements in the selection of seismic and horizon data and drag and drop of Petrel contours; DecisionSpace and Petrel users get a more straightforward ribbon map when they drag and drop a seismic line layer onto Mapping.

To improve the quality of Production Mapping in PRO, our users have asked us to focus on how deviated well paths are displayed. With advancements in geosteering, modern wells may penetrate the top or base of a key reservoir zone repeatedly. In PRO 2019.1 the user can display the multiple intersections as well as display multiple zones in the same display layer. This ability, combined with PRO's direct connections to key data sources, will give production teams easily updateable maps showing the spatial distribution of key producing zones.

Anyone using the PostGIS opensource database will be glad to see the ability to display data directly from the database, exchange data from the database to other sources and the ability to use data from the database as input to grid creation.

Maps drawn outside of the Anglosphere will benefit from improvements in the support for international character sets, ranging from the elusive German ß to the intricacies of Chinese and Japanese text.

Growing user sophistication in the use of Petrosys PRO Surface Modeling has led to several improvements not immediately obvious to the casual user. Lowest closing contour calculations can have sealing faults that don't have to be closed. Prospect outlines based on lowest closing contours may contain 'holes' based on local surface depressions or other structures: Shapefiles with this topology can now be successfully used in Petrosys PRO volumetrics. Point data from Excel and GIS sources can now be optionally regarded as representing lines to allow inclusion of the implied gradient in surface computations. The inclusion of all input data for gridding, and not just that within the current AOI, can now be enabled, as can elliptical search radii.

Read on for more details on these options and more, or for more information please contact your nearest support office or email <u>support@petrosys.com.au</u>.

Log Signature Maps

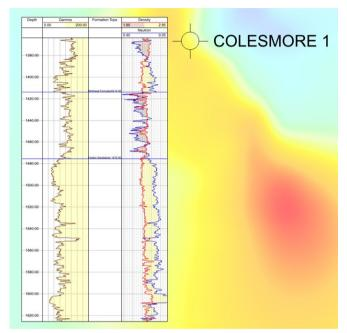
Petrosys PRO supports log signature displays, building on 2019.1 well log exchange & well log viewer functionality.

Users can now connect to their interpretation packages and display a wide variety of well log curves directly in Petrosys mapping. These log signatures can be displayed on the map at well top or bottom hole locations. Use of style templates allows for consistent presentation of curves.

Supported log sources include:

- DUG Insight
- IHS Kingdom
- 0DM
- OpenWorks
- Paradigm-EPOS
- Petrel
- DLIS or LAS Files from Petrosys dbMap

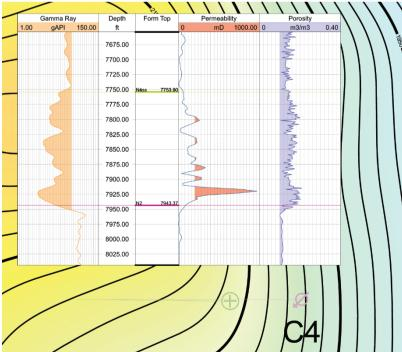
In addition to the 3rd party data sources, DLIS or LAS files catalogued through the Records Management (RM) system in the dbMap PPDM38 data model can be read and displayed on the map.

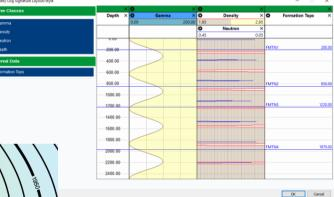


Log displays styles are configured by users and can be saved as re-usable templates (example on right).

Curve classes can be set up to allow many logs mnemonics to be displayed in a preferential sequence. A combination of logs, multiple curves and tracks can be displayed.

Templates can be saved for use in other maps and projects to assist in creating consistent corporate mapping standards.





Logs display can be limited by depth or markers recorded for the borehole.

Depth and formation tops (markers) can be displayed as part of the log template. Full control over height and width of the log signatures is available.

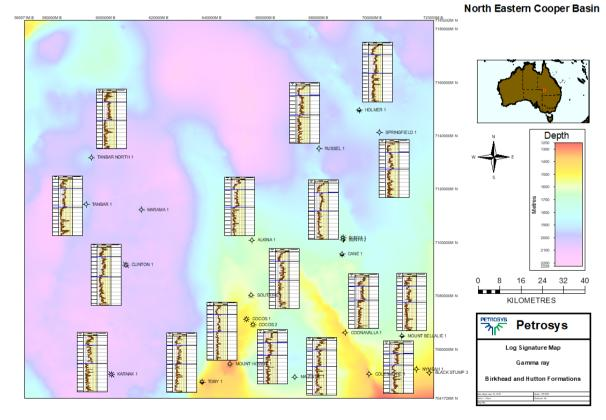
urve classes				Layout / sty	le				
	Log curves for class	Gamma (in order of prefe	erence)		-				
🐈 Add a curve class	h			Depth	Gamma 0.00	200.00 For	mation Tops	Select a temp	late
Samma	Name		🔁 🌩	200.00		PATN		Modify layout/	style
ensity	GR		^						
leutron	GRSL			400.00				Save as temp	late
	GR0002		<u>.</u>	600.00					
	GR0003		u	800.00	PMTNE				
	GRUF		Ŷ	1000.00					
	GR2			1200.00		PMTNB	_		
	HCGR		1.	1400.00					
	HSGR			1600.00					
	SCGR		<u>_</u>	1800.00					
	SSGR		~	1800.00	r			Hide empty tr	acks?
<plot name="">></plot>	asignature] .
				2 items s	elected				
epth range epth type Subsea	a Depth units Metr	ic 🔻	Birkhead Formatic		elected		Buffer above	50	
mit top depth Format	a Depth units Metr	ic 🔻		n JasonDixon	elected				
epth range epth type Subsea mit top depth Format	a Depth units Metr	ic 🔻	Birkhead Formatic Hutton Sandston	n JasonDixon	elected		Buffer above Buffer below		
epth range epth type Subsea mit top depth Format mit base depth Format	a Depth units Metr ion Top ion Top	ic 🔻		n JasonDixon	elected				
pth range spth type Subsea mit top depth Format mit base depth Format ssting location Surface	a Depth units Metr ion Top ion Top	ic 🔻	Hutton Sandston	n JasonDixon e JasonDixon	elected				
epth range epth type Subsea mit top depth Format mit base depth Format osting location Surface	a Depth units Metr ion Top ion Top	ic •	Hutton Sandston	n JasonDixon	elected				
epth range epth type Subsea mit top depth Format mit base depth Format osting location Surface Size and offset	a		Hutton Sandston	n JasonDixon e JasonDixon	elected				
epth range epth type Subsee mit top depth Format mit base depth Format osting location Surface Size and offset Width 15 m	a Depth units Metr ton Top Top Metric Metric Metric Metric Metric Metric Metric Metric Metric Metric Metric Metric Metric Metric Metric Metric Metric Metric Metric Metri		Hutton Sandston	n JasonDixon e JasonDixon tyle			Buffer below		
eph range eph type Subsez mit top depth Format mit base depth Format osting location Surface Size and offset Width 15 m	a		Hutton Sandston s Subsea	n JasonDixon e JasonDixon tyle order 1 -	Fill type	Solid			
epth range epth type Subsee mit top depth Format mit base depth Format osting location Surface Size and offset Width 15 m	a Depth units Metr ton Top Top Metric Metric Metric Metric Metric Metric Metric Metric Metric Metric Metric Metric Metric Metric Metric Metric Metric Metric Metric Metri		Hutton Sandston s Subsea	n JasonDixon e JasonDixon tyle	Fill type		Buffer below		
epth range epth type Subsez mit top depth Format mit base depth Format osting location Surface Size and offset Width 15 m	a Depth units Metr ton Top Top Metric Metric Metric Metric Metric Metric Metric Metric Metric Metric Metric Metric Metric Metric Metric Metric Metric Metric Metric Metri		Hutton Sandston s Subsea	n JasonDixon e JasonDixon tyle order 1 -		Solid	Buffer below		
epth range epth type Subsee mit top depth Format mit base depth Format osting location Surface Size and offset Width 15 m	a Depth units Metr ton Top Top Metric Metric Metric Metric Metric Metric Metric Metric Metric Metric Metric Metric Metric Metric Metric Metric Metric Metric Metric Metri		Hutton Sandston S Subsea B B	n JasonDixon e JasonDixon tyle order 1 - ackground	Fill type Fill color		Buffer below		
epth range epth type Subsee mit top depth Format mit base depth Format osting location Surface Size and offset Width 15 m	a Depth units Metr ton Top Top Metric Metric Metric Metric Metric Metric Metric Metric Metric Metric Metric Metric Metric Metric Metric Metric Metric Metric Metric Metri		Hutton Sandston S Subsea B B	n JasonDixon e JasonDixon tyle order 1 -	Fill type Fill color		Buffer below		

A new Log signature, tab is available under the /Display/Wells option in mapping. This provides users with a range of focused display style, annotation and controls.

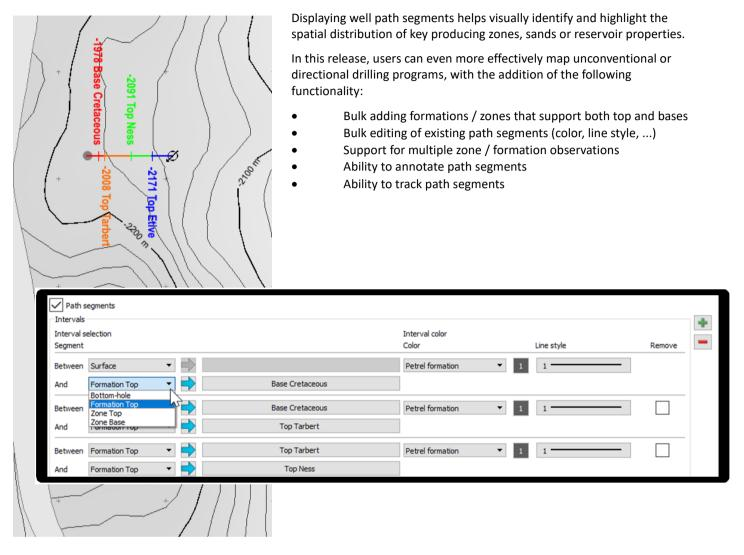
For example, log displays can be limited by depth or markers recorded for the borehole, while the depth and markers can also be displayed as part of the log template.

Full control over height, width, scale, offset and various styles and transparency of the log signature is made available.

Smart focused over post correction is available to assist with tight well spacing and to support users when creating publication and presentation quality map displays.

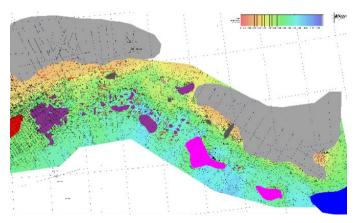


Display Wells Path Improvements



Extract Vector Features from Raster Images

The Petrosys spatial editor now includes support for extracting vector shapes (contours, faults, generic GIS data) from raster images. This functionality can be run by opening a raster map image in the spatial editor and then using the Operations/Extract Shapes from Raster menu option. The desired shapes can be isolated via an image processing toolbox (for example to filter based on colour) and then post-processed to simplify and compress the resulting shapes.



(Left) Original Image of a saved or archived map is shown.

The user wants to extract the prospect polygons (purple shapes) from the underlying grid, seismic lines and and other features to use in their map.

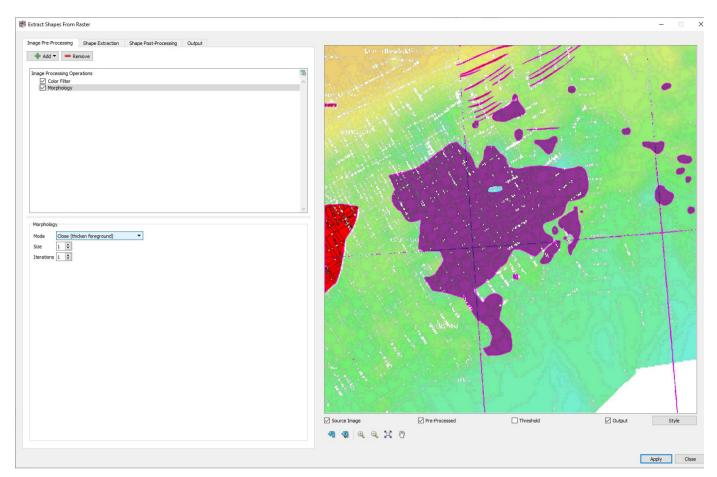
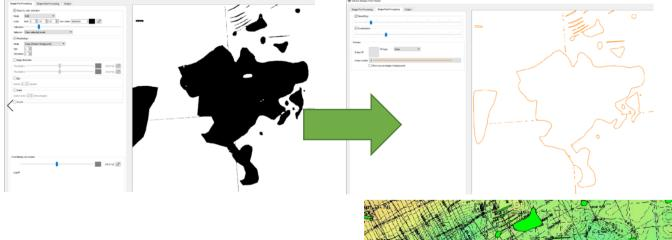
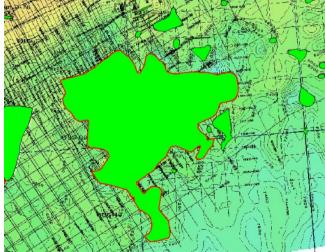


Image processing is applied to remove the seismic lines, faults on the map image (shown above). Then the users highlights the polygons from the image – shown below in the threshold bitmap view (black and white). These resulting polygons are extracted and can be saved to a variety of file formats supported by our spatial data outputs, eg shapefiles, geodatabases, 3rd party data sources, etc.



Then the extracted shapes (from the original image) are easily displayed on the map.

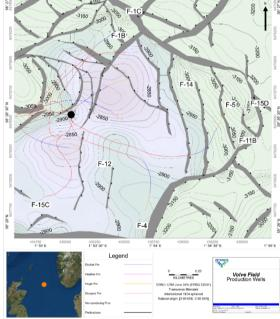


Highlight features introduced in 2019.1

Exchange of Well Log Curves

The Wells Exchange has added support for exchanging 'Log Curve' data between supported data sources. Users will now be able to read Log Curve data from thirdparty data sources like OpenWorks, Petrel, Paradigm, IHS Kingdom, DUG Insight, ODM and DLIS or LAS files and then be able to write that Log Curve data to OpenWorks and Petrel. In addition to third-party data sources, the Petrosys dbMap PPDM38 data model is supported, where DLIS or LAS files previously catalogued through the Records Management (RM) system can be read during an exchange.

nput Data Source Select the data sour	ce vou wan	t to import wells from				
Select the data source you want to import wells from		💮 Well Import \	- 0			
OpenWorks	•	Connect				-
output Data Source			Select the log cur	rves you want to import		
elect the data sour	ce vou want	to export to	Name	Description	Output Name	-
				Bit Size (Created in Geolog)	BS	
	•		BS CALI	HRCC Cal. Caliper (HCAL)	CALL	
etrel	•	Connect		HRDD High Resolution Formation Density (RHO8)	DENS	
			DEPTH	Ticob high Resolution Formation Density (R100)	DEPTH	
Data Types			DRHO	HRDD Density Correction (HDRA)	DRHO	
		Select the data types to import	🗹 ртс	Delta-T (DT)	DTC	
			DTS	Delta-T Shear - Lower Dipole (DT1)	DTS	
		Data Type		Gamma-Ray (ECGR)	GR	
		Well headers	NEUT	Enhanced Thermal Neutron Porosity (NPOR)	NEUT	
		Formations	PEF	HRDD Standard Resolution Formation Photoelectric Factor (PEF		
		Directional surveys	RESD	Array Induction Two Foot Resistivity A90 (AHT90)	RESD	
		✓ Log curves	RESM	Array Induction Two Foot Resistivity A30 (AHT30)	RESM	
			RESS RESS	Array Induction Two Foot Resistivity A10 (AHT10)	RESS	
			TEMP TENS	HTC Temperature (HTEM)	TEMP	
			TENS	Cable Tension (TENS)	TENS	
				15 active, 0 inactive		
			Name	PEF V	alid name +	
<back next=""></back>		K Dictionary id	test_rl	+		
			Dictionary desc.		+	



Production Mapping

Display/Wells introduces the ability to display multiple path segments in the same display layer. The 'Path' panel has been split into the well full path and path segments display. Users can select multiple path segments, with rich control over the segment start and end point. As in previous versions, when selecting formations for multi-connect data sources, it is also possible to specify rules to use formations and/or sources/interpreters in preference to others. Users can select different line styles and colors for each displayed path segment, while certain data sources offer extra color options; for example, Petrel data source will offer Petrel well, Petrel well folder, Petrel formation options.

The value in being able to segment the display styles of well paths is to more effectively map, visually identify and highlight the spatial distribution of key producing zone, sand or reservoir properties; and to more effectively map unconventional and directional drilling programs.

PostGIS Spatial Data Support Added

PostGIS, the spatial database extender for the PostgreSQL object-relational database, is becoming more popular at some sites, particularly in Norway. We have now added the ability to read PostGIS spatial data. This means users can now find a PostGIS connection available Display/GIS in Mapping, and as an input data source in the Spatial Data Translator and as an input data source when creating a grid.

Paradigm 18p1 Support Pack and Petrel 2019.1 Supported

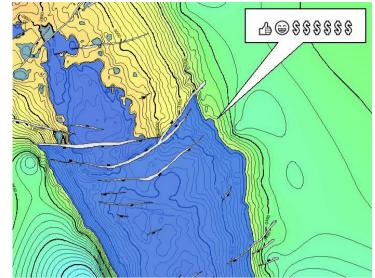
Support for the latest Paradigm 18p1 Support Pack and Petrel 2019.1 has been added for Windows and Linux (Paradigm only). All versions of Paradigm and Petrel supported by Petrosys PRO 2018 remain supported.

Improved Support for non-ASCII Text

PRO 2019.1 adds better support for non-ASCII text being used throughout the application. For example, using Arabic characters in a legend or displaying emoji-text as a callout to a map feature. Furthermore, maps containing non-ASCII text can now be shared with other PRO users on any platform with any language preference, confident in the knowledge that the text will display as intended.

Surface Modeling Enhancements

Several improvements to Surface Modeling have landed in PRO 2019.1. Support for unclosed sealing faults in lowest closing contour calculations and support for polygons with holes in volumetrics makes volumetric workflows simpler. Allowing GIP, Excel and text point data to be interpreted as



line data reduces the data manipulations that previously had to be done to support these workflows. Addition of a pause task type enables user intervention within a workflow while maintaining the benefits of the workflow's context and consistency.

Two features are available as a technology preview to allow interested users to evaluate their usefulness:

- Allowing data outside the grid area to calculate the grid surface
- Enable a search ellipse to restrict the data used to calculate a grid node during surface calculation

Each technology preview feature is disabled by default but can be enabled via the Configuration Tool. Please contact Petrosys Support for assistance in enabling these features or for further details.

Dispatch Server Connections Removed

Support for Dispatch Server connections, initially deprecated in Petrosys PRO 2018.2, has been removed. All Dispatch Server connections can be replaced with equivalent remote connections if required.

Notes for Upgraders

Upgraders from Petrosys PRO 2018 should be aware of the following changes:

- The Petrosys Dispatch Server, which allowed access to third-party data sources on remote hosts has been removed. Similar functionality is available through the remote connections feature, which was released in Petrosys PRO 2018.2. Please consult the help documentation or contact Petrosys Support for more information on this feature.
- Petrosys PRO 2019 requires a new license file. Please obtain your license file by logging on to the <u>Petrosys Client</u> <u>Portal</u> or contacting <u>Petrosys Support</u>. If you already have a license file for PRO 2019.1 then you do not need an updated license file for PRO 2019.2
- Petrosys PRO 2019 now saves map files and panels.pnd in the UTF-8 codec. This means earlier versions of Petrosys PRO may not open these files correctly, or the text within them may not display correctly.
 - Petrosys PRO 2019 is backwards compatible with Petrosys PRO 2018, except for:
 - Dispatch server connections will not be connected. Petrosys PRO will prompt for a replacement connection.

Upgraders from versions of Petrosys PRO earlier than 2018 should consult the Petrosys PRO 2018 and earlier release notes for any relevant upgrade information.

No environment, third-party data source or operating system updates are required for Petrosys PRO 2019. For a full list of supported environments, please see the <u>Petrosys PRO Supported Environments</u> page.

Detailed Release Notes Summary PRO 2019.2.1

Enhancements

Application - User Interface

- 47245 Interactive line and polygon creation can now be ended with Enter key
- 75755 CRS Selector Increased font size for CRS information panel
- 75797 Improved performance of operations that write a large amount of text to the screen in a log

Connections, Import and Export - Petrel

75851 Changes to well header and completion conduits imported to Petrel (Santos)

Mapping - General

67541 Map templates support inclusion of text layers

- 75661 Location map generation performance improved
- 75828 Title Block file selector Default filter file types include both CGM and Excel files

Mapping - Grids, Surfaces and Sampled Data Files

75232 Display grid colorfill and display contours - support to turn on/off single contour levels

Mapping - Map Sheets

66725 Maps support title bars located at top and left of maps

Mapping - Wells

75905 Entries for new Formation or Reservoirs are now added to the Histories (Santos Only)

Seismic (SDF) Editor

75782 SDF Editor - Improved performance when deleting a large amount of lines

Spatial Editor

75523 Improvements to the spatial editor for creation of fixed length line segments at specific angles

Surface Modeling - Exchange

71973 Grid Exchange: Additional field mapping options added

70962 Grid Exchange - No longer required to select an input data type

Surface Modeling - Gridding

57890 SEGY - performance improvement in reading velocity and 3D velocity interpolation

26 entries

Detailed Release Notes Summary PRO 2019.2.1

Bug Fixes

3D Viewer - General

75504 Viewer3D map file layer could cause a crash during undo

Application - Printing and Publication

75753 Image Export - All text is displayed correctly

Connections, Import and Export

74971 Exporting a map with a colorfill grid to CGM format outputs colors that match the map display

76064 Well Import Wizard - dbmap PPDM38 formation tops export now works

Connections, Import and Export - Excel

75676 Export of DMS coordinates to Excel writes in correct format

Connections, Import and Export - OpenWorks

75908 Fixed a potential crash when reading 2D seismic line data from OpenWorks

75881 Fixed a potential crash when reading Well Log Curve data from OpenWorks

75200 Added a Preference to control the number of the Petrosys PRO instances

Connections, Import and Export - Petrel

76072 Correct missing values are now used when writing 3D seismic horizon interp to Petrel

75840 Multi polygons written to Petrel as part of "single object" correctly include attribute values

dbMap - Client

75836 PLDB - Filtering by Polygon file now works (PPDM3.8 clients only)

Documentation - Online Help

76036 Grid process arithemtic help page for else if else statement is wrong

Mapping - General

76077 Display/Picture: Crash fixed when PIC files have a large palette

75655 DIsplay/Excel Table correctly shows Excel worksheets with cells containing double quotes

Mapping - GIS, Spatial and Culture

76091 Shape files with 'measure' dimension defined display correctly in Display/GIS

Mapping - Map Sheets

75923 Map border and annotation drawn correctly for all geographic extents

Mapping - Wells

75888Fixed log signatures from Petrel not displaying in some cases with depth units in feet.75550Log signatures - Default option to not show formation depths now honoured

Seismic (SDF) Editor

⁷⁵⁷⁹⁶ SDF Editor - Line rename does not truncate last character when using "Match end of existing line name"

Spatial Data Translator

75709 Rotated grids written to OpenWorks are at incorrect location

Spatial Editor

75590 Spatial Editor grid input area of interest honours selected map extent

Surface Modeling - Contouring

52410 Automatic contour file naming under the Grid/Processes/Arithmetic should also preserves the file path when selecting

28176 Contour files were limited to have maximum of 10,000 points

Surface Modeling - General

- 54721 Clipping grid to polygon significant performance improvement
- 72508 Surface modelling could crash when processing files with formatting % character in the filename
- 63103 Zone selection widget can now handle an invalid WDF filename

Petrosys Release PRO 2019.2.1

Application - Printing and Publication

Detailed Release Notes

3D Viewer - General

Viewer3D map file layer could cause a crash during undo 75504

Viewer3D processes Map file layer undo correctly.

Image Export - All text is displayed correctly 75753

A bug has been fixed in the Mapping /File/Export/Raster Image option where some text would not be rendered at certain DPIs

Application - User Interface Enhancements

Interactive line and polygon creation can now be ended with Enter key 47245

When interactively creating lines and polygons on a map you can now end the current segment by using the Enter key as well as double clicking with the mouse. In addition the Escape key will undo the last entered point, equivalent to using the right mouse button.

CRS Selector - Increased font size for CRS information panel 75755

In CRS selector panels, the font used for displaying the detailed information about the selected CRS is now the standard font size rather than the small size.

Improved performance of operations that write a large amount of text to the screen in a log

Operations that write a lot of text into a log window on screen, such as the Seismic Editor(SDF), now are significantly faster in some cases. e.g. The import of a Petrosys SDF from an ASCII file is about 5 to 10 times faster.

Connections, Import and Export

Exporting a map with a colorfill grid to CGM format outputs colors that 74971 match the map display

This fixes a bug introduced in 17.4 where grids would be exported to CGM with a reduced color range.

Well Import Wizard - dbmap PPDM38 formation tops export now works

76064

In previous versions Well Import Wizard exporting well formation tops to dbMap PPDM38 doesn't work. This has now been fixed.



Bug Fixes

Bua Fixes

Connections, Import and Export - Excel Bug Fixes

Export of DMS coordinates to Excel writes in correct format 75676

In previous versions, exporting Excel coordinates from a layer displayed on a map would always write geographic coordinates in decimal degree format, even when DMS format was selected in the user interface.

Connections, Import and Export - OpenWorksBug Fixes

Fixed a potential crash when reading 2D seismic line data from OpenWorks 75908

A potential crash has been fixed when retrieving 2D seismic line coordinate data from an OpenWorks project.

Fixed a potential crash when reading Well Log Curve data from OpenWorks 75881

A potential crash has been fixed when retrieving Well Log Curve data from OpenWorks.

Added a Preference to control the number of the Petrosys PRO instances

75200

A Preference has been added to control if only a single instance of the Petrosys PRO application should be allowed at any one time.

Connections, Import and Export - Petrel Enhancements

Changes to well header and completion conduits imported to Petrel (Santos) 75851

Well headers imported from dbMap to Petrel now include a Reference Well field.

Completion conduits (tubing) imported to Petrel are now filtered to exclude pulled tubing and tubing missing length values.

Connections, Import and Export - Petrel Bug Fixes

Correct missing values are now used when writing 3D seismic horizon interp to Petrel 76072

An issue has been fixed where the wrong missing value was used when writing 3D seismic horizon interp to Petrel using the Exchange/3D Seismic Surfaces option. This would result in very large z values being loaded, and the z range of the horizon would be incorrect.

Multi polygons written to Petrel as part of "single object" correctly include attribute values 75840

In previous versions, all attribute values for multi-polygons (including holes) written to Petrel were blank.

Petrosys Release Notes

PLDB - Filtering by Polygon file now works (PPDM3.8 clients only) 75836

For dbMap PPDM3.8 clients with Prospects and Leads (PLDB), the option to filter prospects by Petrosys polygon file is now working. Previously it came up with an error about a missing panel.

Documentation - Online Help

Grid process arithemtic help page for else if else statement is wrong 76036

Grid/Process/Arithmetic help page showing elseif conditional has correct brackets around the condition.

Map templates support inclusion of text layers 67541

The Display/Text option has been enhanced to optionally allow text to be positioned relative to the map paper coordinates (instead of anchored to an Easting/Northing location), and when this is enabled, the text item can be saved into a map template.

Location map generation performance improved 75661

The performance of location map generation has been improved. Two improvements have been made.

The first is always on, and may reduce the time taken to generate location maps by 50%.

The second improvement is off by default and can be enabled via the advanced configuration option in Configuration Tool/Advanced/Location Map/Use suspended processes for generating location map contents. When enabled, this option will cause Petrosys PRO applications that can draw location maps to have child processes on standby ready to create the location map when required. This is a trade-off between consuming extra system resources verses the possible performance improvement.

Title Block file selector - Default filter file types include both CGM and **Excel files** 75828

The titleblock file selector now shows both Excel and CGM file formats by default.

Mapping - General

Display/Picture: Crash fixed when PIC files have a large palette

A crash has been fixed that could occur when displaying Petrosus PIC files, either directly with /Display/Picture or via an embedded map template picture.

DIsplay/Excel Table correctly shows Excel worksheets with cells containing double quotes 75655

In previous versions displaying an Excel file with one or more cells containing double-quote characters would cause the Excel table not to display correctly.

dbMap - Client

Mapping - General



Enhancements

Bug Fixes

Bug Fixes



Mapping - GIS, Spatial and Culture

Shape files with 'measure' dimension defined display correctly in 76091 **Display/GIS**

In version 2019.1, Display/GIS would not display any shapes from shape files with the 'measure' coordinate dimension enabled. This has been fixed.

Mapping - Grids, Surfaces and Sampled Data FilesEnhancements

Display grid colorfill and display contours - support to turn on/off single contour levels

It is now supported to turn on/off individual single contour levels in grid colorfill display contours display. Same for contours display.

Mapping - Map Sheets

Maps support title bars located at top and left of maps 66725

Petrosys maps have long supported a title bar drawn at the bottom or right of the map area. In addition to these locations, a title bar can now be positioned to the top or left of the map area.

Mapping - Map Sheets

Map border and annotation drawn correctly for all geographic extents 75923

A bug was introduced in Petrosys PRO 2017.1, where borders for maps with geographic extents located a long way from the central meridian of the associated CRS could be drawn incorrectly.

Mapping - Wells

Entries for new Formation or Reservoirs are now added to the Histories 75905 (Santos Only)

Adding new formations or reservoirs to a well, now adds an entry to the associated histories table.

Mapping - Wells

Fixed log signatures from Petrel not displaying in some cases with depth units in feet. 75888

In some cases, log curves from Petrel would not display in a log signature map when the Petrel depth units was set to feet. This has now been fixed.

Log signatures - Default option to not show formation depths now honoured

In Log signatures display the default option to not show formation depths now honoured in all cases. Previously it had to be cycled on and then off again to be picked up.

Bug Fixes

Enhancements

Bug Fixes

Enhancements

Bug Fixes

Enhancements

SDF Editor - Improved performance when deleting a large amount of lines

75782

The peformance of line deletion has been significantly improved. For large SDF's it can now be upto 100 times faster

SDF Editor - Line rename does not truncate last character when using

In the Apps/Seismic (SDF) application, the /Edit/Line/Rename option now works correctly for the "Match end of existing line name" mode. Previously it would truncate the existing line name by one too many characters.

Spatial Data Translator

"Match end of existing line name"

Rotated grids written to OpenWorks are at incorrect location 75709

Rotated grids written to OpenWorks projects are at the correct locations.

Improvements to the spatial editor for creation of fixed length line segments at specific angles 75523

Several changes have been made to the spatial editor to make it easier to create lines of specific lengths or angles

- The interactive edit tool reports the length and angle of the current line segment being created
- > The interactive edit tool allows newly created lines or polygons to be split into individual line segments
- A new operation "Split into line segments" allows existing lines or polygons to be split into individual line segments
- > A new interactive tool "Add line segments" allows creation of lines by defining the length and angle prior to creation. This tool optionally allows multiple parallel line segments to be created.

Spatial Editor

Spatial Editor grid input area of interest honours selected map extent

This fixes a bug introduced in version 2019.1 where defining the geometry of a grid in the spatial editor from a map extent did not correctly set the grid extents and origin.

Surface Modeling - Contouring

Automatic contour file naming under the Grid/Processes/Arithmetic should also preserves the file path when selecting 52410

When creating a grid in Grid/Process/Arithmetic, the path assigned to the output contour file (if contouring is enabled) will now be preserved if the name of the output grid is changed. Previously, when the name of the output grid was changed, the path of the output contour file would be removed.

Spatial Editor

75590

Bug Fixes

Bug Fixes

Bug Fixes

Enhancements

Bug Fixes

75796

Seismic (SDF) Editor

Seismic (SDF) Editor

Contour files were limited to have maximum of 10,000 points 28176

Contour files can be created with contours having more than 10,000 points

Surface Modeling - Exchange Enhancements

Grid Exchange: Additional field mapping options added 71973

The "Bulk apply" option in Grid Exchange has now been extended to all output datasources. Additionally, input grid attribute values can be included as template parameters.

Grid Exchange - No longer required to select an input data type 70962

The mandatory data type filter has been removed from the input data source selector in Grid Exchange. This allows you to exchange grids of multiple data types in a single exchange task.

Bug Fixes

Surface Modeling - General

Clipping grid to polygon significant performance improvement 54721

Grid/Processes/Clip to Polygon performance has been greatly improved on Windows.

Surface modelling could crash when processing files with formatting % character in the filename 72508

File names with formatting character (%) are processed correctly.

Zone selection widget can now handle an invalid WDF filename 63103

Zone selection is handled correctly when invalid WDF file is selected in Back Interpolate to WDF.

Surface Modeling - Gridding Enhancements

SEGY - performance improvement in reading velocity and 3D velocity interpolation 57890

Reading stacking velocities from SEGY files has been speeded up by using multi-threading and optionally having local copies of SEGY files when they are network drive. SEGY 3D velocity interpolation has been redesigned to use significantly less memory and fast process time.

20 entries

Detailed Release Notes Summary PRO 2019.2

Enhancements

Application - General

- 19486 Windows Installer package now always creates a log file
- 72909 Added metadata recording the full pathnames for data
- 75309 Support added for Redhat Enterprise Linux 8

Configuration - General

74875 Added option to set install directory to Windows custom_install.vbs script

Connections, Import and Export

- 45840 Text File Display and Import Line numbers now shown in the preview window
- 66802 Text file import to SDF Shows more lines in the preview window
- 74626 Added support for reading LAS v2.1 well log files.
- 74790 Improved LAS well log file reader tolerance of blank lines
- 74081 Improved performance and reduced memory use of reading LAS files.

dbMap - Client

- 74578 Santos LIMS database URL updated
- 74771 Initial and current permit added to dbMap well list (Santos only)

Mapping - Editors

29817 Conversion of data in raster images to vector formats

Mapping - General

75186 Display Faults - Fault symbols are disabled when no style is set for either centerline or polygon type

Mapping - Grids, Surfaces and Sampled Data Files

74991 Contour increment offset was added in grid colorfill display layer

Mapping - Wells

17562 Petrosys PRO adds support for Log Signatures

73561 Production Mapping features for PRO 2019.2

Surface Modeling - Contouring

72396 Added support of attribute grids in lowest contours generation to clip resultant closures

Surface Modeling - General

74067 Added output to CSV format in Grid/Statistics/Inside Polygon

Surface Modeling - Gridding

74731 Provide warning when user attempts to create excessively large grid

Surface Modeling - Workflows/Scripting

74927 Well measured depth is added into the well penetration report

Detailed Release Notes Summary PRO 2019.2

Bug Fixes

3D Viewer - General

74676 Extent selector- Switching between different extent types is correctly applied and remembered

Application - General

74824 Removed unnecessary image formats from image selectors

Application - Printing and Publication

74861 PDF export now has text searchable by PDF viewers

Connections, Import and Export

- 75022 Paradigm and OpenWorks plugins now connects on Windows when the project folder name has spaces
- 63302 Raster/DEM imported to a Petrosys grid was off by a cell or two
- 75431 UKOOA export is no longer truncated to three characters
- 75400 Fixed merge mode always "keep" when importing seismic horizons to SDF
- 74788 Imported extremely large grids from Raster(Tiff) don't have weird edges any more
- 73943 Added support for reading DLIS files with non-uniform samples.
- 74820 Grids are not corrupted any more when being written and disk space is low

Connections, Import and Export - Esri

75239 Petrosys SDE connection prompts for username and password when opening dbm files only when needed

Connections, Import and Export - Petrel

- 75000 Configured point logs written to Petrel now contain correct attribute values (Santos only)
- **Z5240**Exchange well tubing to Petrel now correctly handes NULL end dates (Santos only)

dbMap - Client

74920 Some dbMap menu options did not appear after being prompted to login to the database

Documentation - Online Help

 75268
 Line End Styles topic now displayed correctly in help viewer contents

Mapping - General

- 75234 Mapping Display/Text Read from file does not duplicate the text
- 73727 Colour Bar no longer prompts to set units to axis label when units are not available

Mapping - GIS, Spatial and Culture

- 75273 Display/GIS dbMap GIS Selection file filter is no longer hidden
- 75310 Display/GIS: multi-point shapes draw correctly when displayed for a second time

Mapping - Wells

- 74955 Improved performance of using native OpenWorks well symbols for large datasets.
- 75333 Display/Drilling Opportunities does not display well path
- 75190 Display/Wells from Paradigm could crash when data selection changed

Seismic (SDF) Editor

75305 File/Export/Fixed format now exports all data correctly

Surface Modeling - General

- 74900 Interactive prompt panel supports more than 100 prompts
- 75277 Grid/Process/Derivatives now returns success correctly

Surface Modeling - Gridding

74924 Cross validation will warn users there can be multiple gridding runs based on the number of input data points.

Surface Modeling - Volumetrics

75048 Probabilistic Resource Calculator results can now be opened in the associated application

Petrosys Release PRO 2019.2

Detailed Release Notes

3D Viewer - General

Extent selector- Switching between different extent types is correctly applied and remembered 74676

The /Extent/Select dialog now works correctly when switching between different extent types. The selection is also remembered correctly for when you next bring up the option.

Application - General

Windows Installer package now always creates a log file 19486

The Windows Installer packages will now always create an install log for the installation. In the event of an installation error, this log file can assist Petrosys support to diagnose the problem and provide a solution.

Added metadata recording the full pathnames for data 72909

Full path names are now added as metadata to .dbm, .tsk and .3dm files. This can help identify original source data location when a file has been moved or is recovered from archive.

Support added for Redhat Enterprise Linux 8

Petrosys PRO is now supported on Redhat Enterprise Linux 8.

Application - General

Configuration - General

74824 Removed unnecessary image formats from image selectors

In Petrosys PRO 2019.1 a number of unnecessary image formats where available for selection in image selectors (e.g. *.icns, *.wbmp). These have now been removed to make image selection simpler.

Application - Printing and Publication Bug Fixes

PDF export now has text searchable by PDF viewers74861

Exported PDF files now have searchable text again. This was broken in PRO 2019.1.0

Added option to set install directory to Windows custom install.vbs script

74875

An option has been added to the custom install.vbs script to allow users to set the install directory for Petrosys PRO. Please contact Petrosys support for advice when using this method to install Petrosys PRO.

48 entries

Bug Fixes

75309

Enhancements

Enhancements

Bug Fixes

Text File Display and Import - Line numbers now shown in the preview 45840 window

When defining the format for a fixed-format text file, the line numbers of the file are shown in the preview widget. For comma, tab or space separated data, the line number of the cell clicked on in the preview is shown in the header. This helps select the number of header lines to skip.

Text file import to SDF - Shows more lines in the preview window 66802

The "Import/ASCII Fixed Format File to SDF" option now shows 5000 lines in the preview window rather than 100. Addiotiontally, it now shows the line numbers down the left of the preview window to help when selecting the number of header lines to skip.

Added support for reading LAS v2.1 well log files. 74626

LAS v2.1 well log files can now be used as input for well log exchange in the Wells Import Wizard.

PPDM38 catalogued LAS v2.1 files are also supported for display of log signatures.

Improved LAS well log file reader tolerance of blank lines 74790

When reading well log data from non-compliant LAS files, blank lines are now ignored.

Improved performance and reduced memory use of reading LAS files.

Improved the performance and reduced the memory use while reading LAS files for exchange or display as log signatures.

Connections, Import and Export

Paradigm and OpenWorks plugins now connects on Windows when the 75022 project folder name has spaces

When running Petrosys on Windows in a folder name that contained spaces or other special characters like '&' or '<', connecting to Paradigm did not work. Similarly, it was not possible to start the OpenWorks DevKit plugin, when trying to display or read 3D seismic surfaces. These issues have been fixed.

Raster/DEM imported to a Petrosys grid was off by a cell or two 63302

Raster/DEM files imported into a Petrosys grid now have the correct origin. Previsouly the origin could have been off by half a cell from the input file ..

UKOOA export is no longer truncated to three characters 75431

The 'Export/Petrosys/Seismic SDF to UKOOA' option now outputs the full line width. In 2019.1.1 it was broken with the output being truncated to three characters.

Fixed merge mode always "keep" when importing seismic horizons to SDF

75400

The option to overwrite existing data when importing seismic to SDF was being ignored, resulting in existing SDF data always being kept. This has now been fixed.

Bug Fixes

74081

Imported extremely large grids from Raster(Tiff) don't have weird edges any more 74788

In previous versions when importing an extremely big grid from raster(Tiff) the result grid has wrong edges. This has now been fixed.

Added support for reading DLIS files with non-uniform samples. 73943

DLIS files with non-uniform samples can now be used for inputs to well log exchange and for display in log signatures.

Grids are not corrupted any more when being written and disk space is low 74820

In previous versions when importing an extremely big grid from raster(Tiff) the result grid could be corrupted when the disk is low. Now it has been fixed so that in that case the importing process will fail with proper errors reported.

Bug Fixes

Connections, Import and Export - Esri

Petrosys SDE connection prompts for username and password when opening dbm files only when needed 75239

In previous versions, the Petrosys SDE connection would prompt for username and password when reading layers from a dbm file - including cases where default information had already been provided.

Connections, Import and Export - Petrel Bug Fixes

Configured point logs written to Petrel now contain correct attribute values (Santos only) 75000

When writing configured well log data to Petrel, all attribute values for point logs were written with the same value at each depth. This has now been fixed.

Additionally, appropriate unit conversions are performed if the attribute template has been changed from "General Continuous".

Exchange well tubing to Petrel now correctly handes NULL end dates (Santos only) 75240

When importing well tubing data to Petrel with a NULL end date, the end date in Petrel is correctly set to NULL. Previously it was set to 01/01/1800.

dbMap - Client

Santos LIMS database URL updated

The Santos Well LIMS database URL has been updated to point to the new server.

Initial and current permit added to dbMap well list (Santos only) 74771

The Santos Well list now has the option to show the initial and current permit fields from the well header.

74578

Enhancements

Petrosys Release Notes

Some dbMap menu options did not appear after being prompted to login to the database 74920

When running Mapping from the launcher for the first time, some of the dbMap client specific menu options did not appear, such as Display/Prospects or Lists/dbMap/Web. This only happened if you were prompted to login to a dbMap database before Mapping started. These client specific menu options now appear correctly.

Documentation - Online Help

Line End Styles topic now displayed correctly in help viewer contents 75268

Previously, the Line End Styles topic was displayed with a default topic title in the contents and search pages. It now displays its correct title.

Mapping - Editors

Conversion of data in raster images to vector formats

The Petrosys spatial editor includes support for extracting vector shapes (contours, faults, generic GIS data) from raster images. This functionality can be run by opening a raster in the spatial editor and then using the Operations/Extract Shapes from Raster menu option. The desired shapes can be isolated via an image processing toolbox (for example to filter based on colour) and then post-processed to simplify and compress the resulting shapes.

Mapping - General

Display Faults - Fault symbols are disabled when no style is set for either 75186 centerline or polygon type

Fault display symbols group is disabled when both centreline and polygon styles are disabled.

Mapping - General

Mapping - Display/Text - Read from file does not duplicate the text 75234

When displaying text from a file the text is now not duplicated on subsequent edits.

Colour Bar no longer prompts to set units to axis label when units are not available 73727

When editing a colour bar layer the axis label can be updated to the units of an associated grid. In previous versions of Petrosys, this would still occur when the units for the associated grid were unknown or not defined.

dbMap - Client

Bug Fixes

Bug Fixes

Enhancements

Enhancements

29817

Bug Fixes

Bug Fixes

Display/GIS - dbMap GIS - Selection file filter is no longer hidden 75273

When using the Filter tab on Mapping - Display/GIS dialog with dbMap GIS as the data source and the Filter type set to SQL, the file picker field is now available for the Selection-file option. Previously, when you chose the Selection-file option, the file picker would remain hidden, so you could not choose a selection file.

Display/GIS: multi-point shapes draw correctly when displayed for a second time 75310

In previous versions, if multi-point data was displayed more than once from the same data source, it would not be displayed.

Mapping - Grids, Surfaces and Sampled Data FilesEnhancements

Contour increment offset was added in grid colorfill display layer 74991

Contour increment offset is supported for contour on-the-fly in grid colorfill display layer.

Mapping - Wells

Enhancements

Petrosys PRO adds support for Log Signatures

Petrosys PRO supports log signature displays, building on 2019.1 well log exchange & dbMap/Web well log viewer functionality.

Users are now be able to connect to their interpretation packages and display a wide variety of log templates directly in Mapping.

Supported log sources include:

- DUG Insight
- IHS Kingdom
- > ODM (IC)
- > OpenWorks
- Paradigm-EPOS
- > Petrel
- DLIS or LAS files catalogued in the dbMap PPDM38 data model.

Some of the display options include:

- Curve classes allow many logs mnemonics to display in preferential sequence
- Combinations of logs and tracks can be displayed
- Logs can be limited by depth or markers
- > Depth and markers can be displayed in log templates
- Templates can be saved for use in other maps and projects

Production Mapping features for PRO 2019.2

Display well path has added the following functionality:

- > Bulk adding formations/zones for datasources that support both top and bases
- Bulk editing of existing path segments (color, line style, ...)
- Support for multiple zone/formation observations
- Ability to annotate path segments
- Ability to track path segments

73561

17562

Petrosys Release Notes

Improved performance of using native OpenWorks well symbols for large datasets. 74955

Some improvements have been made to the native OpenWorks well symbol handling which will result in faster loading and display of OpenWorks wells.

Display/Drilling Opportunities does not display well path 75333

Display/Drilling Opportunities displays well path when selected.

Display/Wells from Paradigm could crash when data selection changed

Data selection filter is handled correctly when displaying wells from Paradigm.

Seismic (SDF) Editor

File/Export/Fixed format now exports all data correctly 75305

A bug was introduced in Petrosys PRO 2019.1 which prevented SDF files from being exported to text files correctly. For example, some of the selected data may have been missing. This has now been fixed.

Surface Modeling - Contouring Enhancements

Added support of attribute grids in lowest contours generation to clip resultant closures 72396

In lowest contours generation it is now supported to specify an attribute grid to clip the resultant closures so that closures only cover the areas where the attribute grid's value satisfies the given condition.

Surface Modeling - General Enhancements

Added output to CSV format in Grid/Statistics/Inside Polygon 74067

Option "Grid/Statistics/Inside Polygon... " now supports CSV file format output.

Surface Modeling - General

Interactive prompt panel supports more than 100 prompts

Surface modeling now handles double the number of scripting interactive prompts. An error message will be displayed if the limit is reached.

Grid/Process/Derivatives now returns success correctly 75277

In previous versions in Surface Modeling Grid/Process/Derivatives returned failure when dx/dy grids are actually successfully generated. This has now been fixed.

Mapping - Wells

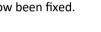
Bug Fixes

75190

Bug Fixes

Bug Fixes

74900



Provide warning when user attempts to create excessively large grid 74731

Grid/Create Grid will warn users if they attempt to create excessively large grid (based on number of columns and rows).

Surface Modeling - Gridding

Cross validation will warn users there can be multiple gridding runs based on the number of input data points. 74924

Cross validation will now warn users there can be multiple gridding runs as the time taken can be lengthy in this case. The warning is based on number of input data points.

Surface Modeling - Volumetrics

Probabilistic Resource Calculator results can now be opened in the associated application 75048

Surface Modeling Probabilistic Resource Calculator results now launch the associated application when clicking the link. In earlier PRO 2019.1 releases, the results were downloaded correctly, but clicking on the link did launch an application to open the results.

Probabilistic Resource Calculator help now displayed correctly when proxy is enabled 75117

Probabilistic Resource Calculator help can now be viewed when the user has configured Petrosys PRO to use a proxy. Previously, a blank page would have been displayed.

Surface Modeling - Workflows/Scripting Enhancements

Well measured depth is added into the well penetration report 74927

In the Surface Modeling well penetration report, measured depth is reported now.

Bug Fixes

Bug Fixes



16 entries

Detailed Release Notes Summary PRO 2019.1.1

Enhancements

Application - General

74585 Chart Analysis - Added gradient histogram equalisation options

Application - User Interface

74272 Better support for Unicode characters in the application

dbMap - Various panels now better support resizing by expanding the list element

Connections, Import and Export

68670 Improve performance of display of images from tiled map services

Connections, Import and Export - Esri

74421 Added support for SDE data stored in Oracle 18c databases

Mapping - General

- 72229 Support added for merging a dbm that has a different color palette
- 74547 Runtime Text Substitution User name and Application Version fields added
- 74265 Files referenced in CGM files can now resolve relative paths against PSPATH
- 74333 Graphics Support added for FlatCap line end style

Mapping - Map Sheets

74230 Default scanning options for map template and extents can be set via a configuration setting

Surface Modeling - Contouring

73784 Selecting well contact points from formation/zone top/base now supported

Surface Modeling - General

- 66140 Introduce grid vertical sense in 'Compute Dip and Azimuth Grids'
- 74372 Introduce grid vertical units in 'Compute Dip and Azimuth Grids'
- 43295 Added run time scan geometry for grid when importing XYZ file to grid
- 42681 Updated help for Surface Modeling/Grid/Dump faults to document interpolation parameter usage
- 74666 Updated Back Interpolate to WDF help topic

27 entries

Detailed Release Notes Summary PRO 2019.1.1

Bug Fixes

Application - General

73953 Directories with unencodable characters now handled

Connections, Import and Export

- 74225 dbMap PPDM38 Cataloging of DLIS files with empty curves has been fixed
- 74148 Fixed XML/HTML log for well log curves in Well import wizard
- 74140 Improved support for ArcGIS web feature services
- 74221 Missing values are handled correctly by Wells Exchange when wells are imported into OpenWorks

Connections, Import and Export - OpenWorks

- 50461 Correct operator and completion date values are now read for OpenWorks well headers
- 74527 Fixed OpenWorks plugin not connecting on some Windows machines

Connections, Import and Export - Petrel

74496 Fixed crash when importing 3D seismic coordinates from Petrel to SDF

dbMap - Client

74041 Well Test Dialog no longer crashes when Oracle cursor sharing is enabled

Mapping - General

- 73636 Bubble map layer names correctly remember custom layer descriptions
- Title block text for system title blocks is restored correctly when dbm's are reloaded
- 74716 Landgrid /File/Preferences/Tracking panel has more space to display global landgrid file name
- 74223 Color Bar no longer shows negative zero (-0) as axis annotation
- <u>74350</u> Legend font is drawn correctly if set to Default
- 74690 Graphics Custom linestyles with larger scale factor now supported

Mapping - Grids, Surfaces and Sampled Data Files

- 74489 Contours computed on the fly from grids can now be exported to spatial data successfully
- 74455 Orthocontouring Crash in panel when creating new group fixed
- 74280 Gridding succeeds after output grid gradient has been edited in mapping

Mapping - Publication

74303 Export of raster images with "Map contents only" consistently writes correct georeferencing information

Mapping - Wells

- 74588 Formation tops Well name annotation now works with custom format
- 74205 Petrel wells are displayed when data selection changes and dynamic map extent is used
- 74269 Selected zones now highlighted in zone selector picker

Surface Modeling - Contouring

73232 Contouring around faults does not end up in an infinite loop

Surface Modeling - General

- 74283 Collecting output files step is much faster for large workflows
- 74339File/Import/Petrosys Grid off by one cell in vertical direction error has been corrected

Surface Modeling - Gridding

74277 Point data gridding error when reading Excel using .xft file has been fixed

Surface Modeling - Workflows/Scripting

74332 File/OpenWorkflow handles network path correctly

Petrosys Release Notes

Petrosys Release PRO 2019.1.1

Detailed Release Notes

Application - General

Chart Analysis - Added gradient histogram equalisation options

Gradient histogram equalization is now available on the Chart Analysis dialog.

Application - General

Directories with unencodable characters now handled 73953

An advanced option has been added to the Grid AOI and Text CRS crawlers so they can handle directory and file names which are not legal within the current system codec. This may occur when files have been created on a shared file system by a system with a different, incompatible codec.

When enabled, file names may be displayed in the user interface and log files incorrectly, but the file contents will be crawled as expected.

Application - User Interface

Better support for Unicode characters in the application 74272

Building on the work done in PRO 2019.1 this release has improved again the support Unicode characters throughout the application.

Specifically:

- dbm, tsk and 3dm filenames can have Unicode in the filename.
- > Title Block substitution text supports Unicode in the content.
- Excel display via both /Display/GIS and /Display/Excel Table supports Unicode in the Excel filename and Excel content.
- MIssing file resolution supports filenames with Unicode.

dbMap - Various panels now better support resizing by expanding the list element 70759

Various panels in the dbMap well header dialogs now better support resizing by expanding the list element.

Connections, Import and Export Enhancements

Improve performance of display of images from tiled map services 68670

The time taken to download and display images from tiled raster services (for example, Bing Maps, WMTS, ArcGIS) has been significantly improved, with an approximate speed up of 25x for large numbers of tiles.

74585

Bug Fixes

Enhancements

Enhancements



Bug Fixes

dbMap PPDM38 - Cataloging of DLIS files with empty curves has been fixed

74225

In previous version when cataloging DLIS files to PPDM38 dbMap, if the DLIS had empty curves the cataloging process will fail. Now it will succeed by ignoring the empty curves.

Fixed XML/HTML log for well log curves in Well import wizard 74148

In previous version well import wizard does not generate correct HTML report for well log curves exchange. This has now been fixed.

Improved support for ArcGIS web feature services 74140

Improvements have been made to the methodology for accessing ArcGIS web feature services which allows access to some servers (configured with explicit object ids) that did not previously work.

Missing values are handled correctly by Wells Exchange when wells are imported into OpenWorks 74221

In previous version during well log curves exchange to OpenWorks missing values could be mistakenly treated as non-missing values. This has now been fixed.

Connections, Import and Export - Esri Enhancements

Added support for SDE data stored in Oracle 18c databases 74421

Petrosys includes support for accessing Esri ArcSDE databases running on an Oracle 18c database. This uses a new method to access the SDE data and needs to be explicitly enabled - please contact Petrosys support for details.

Connections, Import and Export - OpenWorksBug Fixes

Correct operator and completion date values are now read for OpenWorks well headers

The OpenWorks well header WL_CURRENT_OPERATOR and COMPLETION_DATE fields are now being used for the Current Operator and Completion date. Previously the DATA_RELEASE_DATE was incorrectly being treated as the Completion date and DRILLING_OPERATOR as Current operator.

Fixed OpenWorks plugin not connecting on some Windows machines

74527

For some Windows machines with OpenWorks installed, it was not able start the OpenWorks DevKit plugin, when trying to display or read 3D seismic surfaces, for example. This has been fixed.

Connections, Import and Export - Petrel

Fixed crash when importing 3D seismic coordinates from Petrel to SDF

74496

Bug Fixes

No longer crashes when importing 3D seismic coordinates from Petrel to SDF.

dbMap - Client

Bug Fixes

Well Test Dialog no longer crashes when Oracle cursor sharing is enabled

74041

A crash in the Well Test dialog that can occur when Oracle cursor sharing is enabled has been fixed.

Mapping - General Enhancements

Support added for merging a dbm that has a different color palette 72229

Base Map Template and File/Merge option now support merging .dbm file with different color palette.

Runtime Text Substitution - User name and Application Version fields added 74547

The runtime text substitution fields <<USER>> and <<PVSNO>> have been added to the help documentation as well as showing up in the green plus (+) button dialog of available fields.

Files referenced in CGM files can now resolve relative paths against PSPATH 74265

Files that are used in CGM files can now use a relative path, with that relative path then appended to each entry in the standard search path PSPATH when attempting to resolve the file.

For example, if a title block references a PNG file as 'logos/company.png', then Petrosys PRO can resolve this path to the file \$ps_local/logos/company.png.

Graphics - Support added for FlatCap line end style74333

Support has been added for the "FlatCap" line end style for graphical lines. This line style end stops right on the start/end of the line, in contrast to the "Butt' style which extends half a line width beyond the start/end point.

This style is accessible in the standard line style selector dialog.

Mapping - General

Bug Fixes

Bubble map layer names correctly remember custom layer descriptions

73636

Changes to bubble maps in Petrosys PRO version 2018.3 introduced a bug where custom layer names for bubble map layers would be reverted to the default whenever the layer was edited. This now works as expected.

Title block text for system title blocks is restored correctly when dbm's are reloaded 74252

In previous versions, user entered text for "System" title blocks would sometimes not be displayed correctly when reopening dbm files. This would occur when opening a dbm in a different version of Petrosys and where the current displayed title block was the same as the dbm.

Landgrid - /File/Preferences/Tracking panel has more space to display global landgrid file name 74716

In the /File/Preferences/Tracking panel, there is now more space to display the global landgrid file name so that it does not display truncated it if is more than 28 characters long.

Color Bar no longer shows negative zero (-0) as axis annotation

74223

In previous versions, the Display/Color Bar option could display negative axis values that were very close to zero as negative zero (-0).

Legend font is drawn correctly if set to Default 74350

The font used for drawing the legend will now be used correctly if it is set to "Default". It will inherit the application default font as set in /File/Preferences/Mapping.

Graphics - Custom linestyles with larger scale factor now supported 74690

Custom linestyles with larger scale factor now supported. Previously scale factors above about 4 could cause the application to crash.

Mapping - Grids, Surfaces and Sampled Data FilesBug Fixes

Contours computed on the fly from grids can now be exported to spatial data successfully 74489

In previous versions there was a bug that in grid colorfill display contours generated on the fly couldn't be exported to shapefile, Excel, etc. if the current map sheet CRS differs from the grid CRS. This has now been fixed.

Orthocontouring - Crash in panel when creating new group fixed 74455

The /Display/Grid/Orthocontours option could error and crash when accessing newly created Culture groups. This bug was introduced in 2019.1 and has now been fixed.

Gridding succeeds after output grid gradient has been edited in mapping

74280

Bug Fixes

Surface modeling gridding process succeeds after the output grid has been used for gradient editing in mapping.

Mapping - Map Sheets Enhancements

Default scanning options for map template and extents can be set via a configuration setting 74230

When selection map templates and extents, there are options to enable or disable scanning of legacy map sheet files and dbm files (for extents). A configuration option has been added to control the default behaviour (i.e. the settings for the first time Petrosys is run in a particular project)

Mapping - Publication

Export of raster images with "Map contents only" consistently writes correct georeferencing information 74303

Previous versions of Petrosys PRO would occasionally write incorrect georeferencing information when exporting raster images from the File/Export/Raster option with "Map contents only" enabled.

Mapping - Wells

Formation tops - Well name annotation now works with custom format

When displaying wells in Mapping, the Custom format option on the Formation tops tab now annotates the Well name at the formation location when selected. Previously the well name did not appear on the map.

It is also now possible to annotate other well header attributes at the formation location by typing them into the Custom format field. e.g. the well UWI can be added by typing in <<UWI>>.

Petrel wells are displayed when data selection changes and dynamic map extent is used 74205

Petrel wells display works correctly when the filtering (Data selection) is changed and dynamic map extent is being used.

Selected zones now highlighted in zone selector picker 74269

Zones selected as path segments in Display/Wells are highlighted in the zone selector picker.

Surface Modeling - Contouring Enhancements

Selecting well contact points from formation/zone top/base now supported

73784

Bug Fixes

Bug Fixes

In Surface Modeling it is now supported to select well contact points directly from well formation/zone top/base.

Surface Modeling - Contouring

Contouring around faults does not end up in an infinite loop 73232

In previous version Mapping or Surface Modeling could hang or crash due to contouring entering an infinite loop. This has now been fixed.

Surface Modeling - General Enhancements

Introduce grid vertical sense in 'Compute Dip and Azimuth Grids' 66140

Vertical sense has been added to Compute Dip and Azimuth in order to calculate correct gradients for various grid depth scenarios.

Introduce grid vertical units in 'Compute Dip and Azimuth Grids' 74372

Vertical units has been added to compute dips correctly where the grid z value units might differ from XY units.

Added run time scan geometry for grid when importing XYZ file to grid

Ability to scan imported data for area of interest at task run time has been added for File/Import/XYZ Ascii to grid file option.

Updated help for Surface Modeling/Grid/Dump faults to document interpolation parameter usage 42681

Grid/Dump faults help page has been updated.

Updated Back Interpolate to WDF help topic

Updated help topic for Grid/Back Interpolate/WDF.

Collecting output files step is much faster for large workflows 74283

Collecting output files has been optimized and runs significantly faster.

File/Import/Petrosys Grid off by one cell in vertical direction error has 74339 been corrected

File/Import/Petrosys grid calculates correct origin. This may be half cell off from imported data.

Surface Modeling - Gridding

Point data gridding error when reading Excel using .xft file has been fixed 74277

In previous version the file read time in column file format string saved in .tsk is incorrect which could cause some errors when reading data from Excel. This has now been fixed.

Surface Modeling - Workflows/Scripting

File/OpenWorkflow handles network path correctly74332

File/OpenWorkflow handles network paths correctly.

Surface Modeling - General

Bug Fixes

Bug Fixes

Bug Fixes

74666

Detailed Release Notes Summary PRO 2019.1

Enhancements

3D Viewer - General

62761 OpenInventor upgraded to 9.7.2

Application - General

73383 During file resolution check any relative files against current project directory

73416 Check path mappings against all applicable path mapping

Application - User Interface

71389 Infinite number of decimal places for decimal value entry

Configuration - General

- 73348 Allow From path mapping to be a blank path
- T3882 LIMS Spotfire links updated (Santos)

Configuration - Licensing

- 73764 Tools/License Manager (Windows) Leading and trailing spaces are stripped from hostname when using "Edit/License Server Connection Configuration"
- 73012 Petrosys PRO 2019.1 requires a new license file

Connections, Import and Export

- 71518 Removed Dispatch Server and support for Dispatch Server typed connections in the Connection Manager
- <u>36485</u> Support added for reading PostGIS spatial data
- 72606 Flash wells option added to Well list for DevKit data sources
- 72525 Drag and drop of 2D seismic horizons now creates a layer with just ribbon map displayed
- 72520 Petrel Drag-and Drop into grid input data only prompts when required
- 72278 Petrel DnD Dragging 2D Seismic horizons now filters lines by the Petrel survey folder

Connections, Import and Export - Paradigm-Epos

73705 Added support for Paradigm 18p1 Support Pack on Linux and Windows

Connections, Import and Export - Petrel

70813 Petrel 2019.1 supported

- 72635 Petrel 2D seismic Filtering by Seismic folder is now available in Mapping and Surface Modeling
- 72270 Petrel DnD Default item/layer names are now more descriptive for 2D and 3D horizons

Mapping - Editors

73977 Well Symbol Generator - Added in 72 and 60 degree arc primitives

Mapping - General

- <u>31024</u> /Display/Text has improved support for international character sets
- 63253 Improved layer selection in the Display/Web Service Image/WMS layer selector
- 52961 The selected layer in the Mapping display list is more obviously highlighted
- 63443 Display of contours from Petrel added

Mapping - GIS, Spatial and Culture

20227 Display/GIS thematic mapping allows polygon outline lines to be turned off

Mapping - Grids, Surfaces and Sampled Data Files

73436 Contour on-the-fly performance improved

Mapping - Wells

- <u>30474</u> Display/Wells Path Segments Allow multiple segments in a single display layer
- Add support for reading zones from Petrel
- 53013 Display/Wells/Path Segments fixed logic when well intersects formation multiple times

Surface Modeling - Exchange

43990 Wells Exchanges now supports Log Curve data

46621 Exchange/Wells Import Wizard menu has been renamed to Exchange/Wells

Surface Modeling - General

- 15476 Mean and median grid filter added
- 72080 Lowest closing contour now supports sealing faults that are not closed

Surface Modeling - Gridding

- 73544 Grid outlining performance improved
- 73488 Boundary gridding displays error message when not valid data
- 72382 Grid/Create grid allows users to select input point data type (point or line) for GIP, text and Excel data

Surface Modeling - Volumetrics

72397 Use polygons with holes in volumetrics

- Surface Modeling Workflows/Scripting
- 30618 Pause functionality added to Surface Modeling workflows
- 68862 Tools/DrawMap scripting now insensitive to template dbm layer order

30 entries

Detailed Release Notes Summary PRO 2019.1

Bug Fixes

3D Viewer - General

69912 Visual Studio 2015 OpenMP library now installed

Application - General

73860 Centreline faults are supported in the Esri ArcMap plugin

Application - User Interface

54249 Fixed warning message for Oracle password due to expire

73075 List filter dialogs now follow parent dialog moves

Connections, Import and Export

- 74029 Performance improved when filtering by Paradigm-Epos well DB
- 73889 Exchange 3D Seismic Surfaces no longer crashes if it cannot connect to the OpenWorks DevKit
- 73002 Exchange 3D seismic surface more tolerant of geometry differences

Connections, Import and Export - Excel

73914 Excel integer values with more than 10 digits are correctly saved

Connections, Import and Export - Petrel

72669 Petrel 2D seismic - Import to SDF and dbMap filtering by Seismic folder now works

dbMap - Client

72973 PPDM3.8 Well Checkshot Survey ID, Survey type and Source are now editable

Documentation - Online Help

73198 Print dialog launches correct help topic

Mapping - Editors

74088Spatial Editor reports correct polygon area when projected CRS for data does not have units of metres69379Grid Editor requires confirmation when editing contours with ungridded changes

Mapping - General

- 72558 Map Templates Handle Unicode chars correctly when serialised to dbm
- 74051 Drawing Tools/Closed Shape and Curve Button double click is more reliable on linux
- 73557 Display/Location Map does not crash when enabled for a map with a LocalXY CRS

Mapping - GIS, Spatial and Culture

- 71420Display/GIS correctly draws long lines that are close to the central meridian +180 degrees74002Display/GIS shows the correct number of decimal places for maps created prior to 2018.3
- 72389 Display/GIS/Thematic Mapping Series Range allows entries of bound between -1.0 and 0.0

Mapping - Grids, Surfaces and Sampled Data Files

64318 Display/Grid contour label size fields are updated correctly when the map scale changes

Mapping - Map Sheets

- 70453 Initial map grid line and annotation increments are set correctly for dynamic map extents
- 69527 Map template scale field is editable for dynamic extent in "Fixed Scale" mode

Mapping - Wells

⁵⁷⁷⁹³ Viewing WES plots and then panning, now re-enables the main menus on the mapping window correctly (Santos Only)

Surface Modeling - Contouring

47182 Replacement connection dialog is displayed when running Contour/Grid (by cell) task

Surface Modeling - Exchange

<u>72771</u> Wells Exchange - Fixed an issue with not being able to set formation system values for selected items

Surface Modeling - Gridding

- 72870 Grid/Create Grid from shapefile using formula no longer requests attribute to grid
- 55555 Improved sizing of fault polygons list in gridding
- 73368 Grid input data summary dialog now links to appropriate help topic
- 73136 Grid smoothing now runs when selected after Kriging

Surface Modeling - Volumetrics

72102 Volumetrics thickness reports no longer shows negative thickness

OpenInventor upgraded to 9.7.2

The OpenInventor toolkit used for rendering content in the 3D Viewer has been upgraded to version 9.7.2. This update provides improved performance and stability, and better support for some graphics cards..

3D Viewer - General

Visual Studio 2015 OpenMP library now installed 69912

Petrosys PRO now installs the Visual Studio 2015 OpenMP library, which allows 3D Viewer to run on a PC that does not have this library already installed.

Application - General Enhancements

During file resolution check any relative files against current project directory 73383

Unresolved data files (e.g. file-based layers in a map) that are stored as relative paths are now prefixed with the current map directory and tested against available path mappings. This helps applications find data files when data files have been moved to a sub-directory, simply add a path mapping from the project directory to the new sub-directory, for example from c:\ PetrosysProjects\MyProject => c:\PetrosysProjects\MyProject\dataFiles.

Check path mappings against all applicable path mapping

Unresolved data files (e.g. file-based layers in a map) now compare against a wider range of path mappings that may be applicable. For example, on Windows mapped network drives are compared to any UNC paths and paths are compared case-insensitively.

Application - General

Centreline faults are supported in the Esri ArcMap plugin 73860

The Petrosys PRO plugin for Esri ArcMap now supports drawing of all faults, including centre-line faults.

Application - User Interface Enhancements

Infinite number of decimal places for decimal value entry 71389

Removed the limit of only two decimal places for floating point numbers in the user interface.

Petrosys Release Notes

Petrosys Release PRO 2019.1

Detailed Release Notes

3D Viewer - General

68 entries

Bug Fixes

73416

Bug Fixes

Enhancements

Petrosys Release Notes

Removed Dispatch Server and support for Dispatch Server typed connections in the Connection Manager 71518

The Petrosys PRO Dispatch Server daemon is no longer a supported way to connect to remote data sources from Windows. With the introduction of SSH-based connections in PRO 2018.2, this is now the only method of connecting to remote data source. Existing Dispatch Server connections must be migrated over to use this. Please contact Petrosys Support if you require assistance with using remote connections.

Configuration - General Enhancements

Allow From path mapping to be a blank path 73348

Petrosys PRO now allows blank paths to be used for From fields for automated path mapping. This means a path mapping can be added to handle the case where a data file has been moved into a project sub-directory - enter a blank From field with the new location as the To field and automated path mapping will resolve the file location. If the file is then saved, the new path to the data file will be saved.

Path mapping with a blank From field could cause loading of files to be slow, particularly if there are many data files that use path mapping to resolve to their correct location. It is recommended that any blank From field path mappings to be placed at the end of the path mapping list.

Note: if a path mapping with a blank From field has been entered, and then the configuration is saved using an earlier version of Petrosys PRO, then the blank From field path mapping will be removed. This is due to the way earlier versions process paths and can not be changed.

LIMS - Spotfire links updated (Santos)

using "Edit/License Server Connection Configuration".

Configuration"

Configuration - Licensing Enhancements

Fixed warning message for Oracle password due to expire

In previous versions, Petrosys PRO would display an empty warning if the Oracle password was due to expire. This has now been fixed and the warning text is now shown.

Bug Fixes

73882

73764

54249

List filter dialogs now follow parent dialog moves 73075

List filter popup dialog now follow the list dialog when the dialog is moved. In particular, when the list filter is shown, then hidden and then the dialog is moved, and then the list filter is shown again, the filter appears in the expected location. Previously, the list filter would restore the last location it was shown on the screen.

The Spotfire links have been updated at the request of Santos.

Petrosys PRO 2019.1 requires a new license file 73012

Petrosys PRO 2019.1 requires a new license file. Petrosys support will make a new license file available for maintained clients. Please contact Petrosys support for any questions on licensing.

Tools/License Manager (Windows) - Leading and trailing spaces are stripped from hostname when using "Edit/License Server Connection

In the Launcher option "Tools/License Manager" on Windows, leading and trailing spaces are stripped from hostname when

Connections, Import and Export Enhancements

Application - User Interface

Support added for reading PostGIS spatial data 36485

PostGIS is an extension module for the PostgreSQL database which adds support for GIS and spatial data.

Petrosys PRO now supports reading spatial data from PostGIS spatial databases in a number of contexts:

- Display/GIS
- Spatial Data Translator input
- Grid/Create/Grid input
- Grid/Create/Grid clipping polygons
- Spatial Editor/File/Merge
- Spatial Editor/Clip Polygons
- Mapping/Display/Bubble Maps
- 3D Viewer/Display Point Data
- Volumetrics/Polygons

Flash wells option added to Well list for DevKit data sources 72606

Well lists (Mapping/Lists/Wells) for third-party data sources that require a DevKit, such as DUG Insight, Paradigm, Petrel and SeisWare, now have the Display/Flash well option and associated icon, to flash the currently selected well if it has also been displayed on the map. This functionality is the same as already available for SQL based well data sources.

Drag and drop of 2D seismic horizons now creates a layer with just ribbon map displayed 72525

Drag and drop of 2D seismic horizons from Petrel and DecisionSpace Geosciences into Petrosys PRO Mapping has been changed to create a new 2D seismic line layer with only the ribbon map turned on to show the horizon interpretation. Previously the navigation and line names were also displayed.

Petrel Drag-and Drop into grid input data only prompts when required

72520

Drag-and-drop of items from Petrel into the Surface Modeling/Grid/Create grid/Input data list will now only prompt with the add item screen when required.

For example, previously, when a Seismic Horizon is dragged and dropped, the 3D survey or 2D seismic folder and horizon fields were populated appropriately, and it would prompt you to press OK for adding each 3D survey and horizon. Now it simply adds the items to the list, as it has enough information to make a valid input item. On the other hand, if a 3D Seismic survey is dragged and dropped, it will still prompt you to select the horizon to grid.

Petrel DnD - Dragging 2D Seismic horizons now filters lines by the Petrel survey folder 72278

When a 2D seismic horizon is dragged and dropped into Petrosys PRO Mapping or Surface Modeling, it now creates a layer with the lines filtered by the appropriate 2D seismic survey folder.

Connections, Import and Export

Performance improved when filtering by Paradigm-Epos well DB 74029

Performance has been significantly improved when filtering Wells by Paradigm-Epos Well_DBs for Mapping/Display/Wells, Gridding Input data source and Wells exchange. Previously it could take over 1.5 hours to read 2000 wells, where as now it takes about 40 seconds.

Exchange 3D Seismic Surfaces no longer crashes if it cannot connect to the OpenWorks DevKit 7389

Exchange/3D Seismic Surfaces no longer crashes when OpenWorks is selected as the input data source and it fails to connect to the OpenWorks DevKit.

Bug Fixes

Exchange 3D seismic surface more tolerant of geometry differences 73002

In 3D seismic exchange it is now supported for the case that input and output surveys do not match exactly, but the increment of inline/xline of one survey is multiple of the other survey's inline/xline increment and the two survey areas overlap.

Connections, Import and Export - Excel Bug Fixes

Excel integer values with more than 10 digits are correctly saved 73914

Previously, in contexts where Excel files are written as spatial feature class data (for example Spatial Data Translator, Spatial Editor, Back Interpolate to GIS), Excel numeric values with a large number of digits could be written as blank.

Connections, Import and Export - Paradigm-EposEnhancements

Added support for Paradigm 18p1 Support Pack on Linux and Windows

73705

70813

The Paradigm 18p1 Support Pack is now supported as a data source in all features that previously supported a Paradigm connection on both Linux and Windows.

Paradigm 15.5, Paradigm 17 and Paradigm 18 continue to be supported as data sources.

Connections, Import and Export - Petrel Enhancements

Petrel 2019.1 supported

Petrosys connectivity to Schlumberger's Petrel now supports direct interaction with Petrel 2019.1.

Support for Petrel 2019.1 includes the ability to:

- Drag and drop data from Petrel into Petrosys PRO
- > Import Model grid horizons and 3D seismic interpretation horizons to a Petrosys grid file
- > Import faults from Model grids to a Petrosys fault file
- > Import 2D and 3D seismic navigation and horizon interpretation data to a Petrosys SDF
- Directly display Structural framework horizons, Model grid horizons, Input surface grids and 3D seismic interpretation horizons in Mapping
- > Directly contour Structural framework horizons, Model grid horizon data and Input surface grids in Surface Modeling
- > Directly grid 2D and 3D seismic horizon interpretation data in Surface Modeling
- > Directly display, grid and import well data.
- > Directly display 2D seismic navigation and horizon interpretation in Mapping
- Directly display 3D seismic bin grids in Mapping
- > Directly display Structural Model fault surfaces in 3DViewer
- Directly display fault sticks in 3DViewer
- > Export Petrosys and other third party grids to Petrel

Petrosys PRO continues to maintain support for connections to Petrel 2015.x, 2016.x, 2017.x and 2018.x.

Petrel 2D seismic - Filtering by Seismic folder is now available in Mapping and Surface Modeling 72635

It is now possible to filter 2D seismic lines from Petrel using a Petrel seismic folder when displaying in Mapping or gridding in Surface Modeling.

Petrosys Release Notes

Petrel DnD - Default item/layer names are now more descriptive for 2D and 3D horizons

Drag-and-drop of 2D and 3D seismic horizons from Petrel into Petrosys PRO Mapping and Surface Modeling now gives more descriptive and distinct names to each item created, including whether the item is for 2D or 3D seismic, along with the 3D survey name and horizon.

Connections, Import and Export - Petrel Bug Fixes

Petrel 2D seismic - Import to SDF and dbMap filtering by Seismic folder 72669 now works

The option to filter 2D seismic lines by Petrel folder now works when importing lines from Petrel into SDF (Import/Petrel/Seismic) or dbMap (Mapping/Admin/dbMap Data Transfer/Import/Seismic)

Previously the list of 2D seismic lines would remain empty when this option was used.

dbMap - Client

Mapping - Editors

PPDM3.8 Well Checkshot Survey ID, Survey type and Source are now 72973 editable

For dbMap PPDM3.8 clients, the well checkshot survey header dialog now supports editing the Survey ID, Survey type and Source. Previously these fields were read-only.

Documentation - Online Help

Print dialog launches correct help topic

The print dialog has been attached to the relevant help topic.

Mapping - Editors	Enhancements

Well Symbol Generator - Added in 72 and 60 degree arc primitives 73977

The /Tools/Well Symbol Generator program has been updated to have 72 and 60 degree arc segment primitives.

Spatial Editor reports correct polygon area when projected CRS for data does not have units of metres

Previous versions had an issue where projected coordinates were always assumed to be in metres when reporting lengths and areas for shapes in the spatial editor.

Grid Editor requires confirmation when editing contours with ungridded 69379 changes

The grid editor allows a sequence of editing, where a grid can be generated from contours, and then the contours generated from the grid can be selected to be used as the input contours for future edits. The grid editor now requires confirmation prior to updating the input contours if there are changes that have not been gridded.

Bug Fixes

Bug Fixes

73198

Bug Fixes

/Display/Text has improved support for international character sets 31024

Enhancements

The /Display/Text option has improved support for international character sets. In most situations any international characters that are entered are preserved and displayed correctly.

Improved layer selection in the Display/Web Service Image/WMS layer selector

The layer selector for the Display/Web Map Service/WMS option has been improved to allow layers can be selected from a hierarchy in addition to the existing select and re-order behaviour, which now shows the hierarchical layer name.

The selected layer in the Mapping display list is more obviously highlighted 52961

The current layer is shown using a darker colour to make it more obvious that it has been selected.

Display of contours from Petrel added

Petrel contours can now be displayed in Mapping.

Mapping - General

Map Templates - Handle Unicode chars correctly when serialised to dbm

72558

Bug Fixes

Map templates now better handle Unicode character sets for items in the legend and other elements. They are correctly saved and loaded via dbm files.

Drawing Tools/Closed Shape and Curve - Button double click is more reliable on linux 74051

In the 'Display/Drawing Tools/Closed Shape' and Curve options the double click required to end creation of the line is now more reliable on Linux.

Display/Location Map does not crash when enabled for a map with a LocalXY CRS 73557

It is not possible to show a location map for a map using a Local XY CRS as the extent cannot be shown in a wider context. In previous versions, enabling a location map for a map using a Local XY extent would cause a crash.

Mapping - GIS, Spatial and Culture Enhancements

Display/GIS thematic mapping allows polygon outline lines to be turned off

20227

Display/GIS allows polygon outline to be turned of when setting a thematic polygon fill style. A limitation in previous versions caused the polygon outline to be displayed when just a fill style was desired.

Display/GIS correctly draws long lines that are close to the central meridian +180 degrees 71420

Petrosys PRO maps are drawn using a projected CRS, to flatten the spherical Earth to a rectangular. Several improvements have been made in Display/GIS to handle certain situations relating to the "wrapping" point of the projected CRS (the central meridian, plus or minus 180 degrees), including correctly handling cases where lines oscillate backwards and forwards across this boundary.

Display/GIS shows the correct number of decimal places for maps created prior to 2018.3 74002

In Petrosys PRO version 2018.3, the default number of decimal places for numeric attributes in Display/GIS was changed from 6 to 2. This change caused some maps created prior to this version to change to show 2 decimal places instead of 6. The correct number of decimal places will now be shown based on when the map was created.

Display/GIS/Thematic Mapping Series Range allows entries of bound between -1.0 and 0.0 72389

Previous versions would incorrectly disallow entry of a value for series range in Display/GIS thematic mapping that was less than 0.0 but greater than -1.0.

Mapping - Grids, Surfaces and Sampled Data FilesEnhancements

Contour on-the-fly performance improved

Grid colorfill display contour on-the-fly performance is improved about 400% for the case there are many embedded faults or polygon in the Petrosys grid file or many faults are selected for the third-party grid.

Mapping - Grids, Surfaces and Sampled Data FilesBug Fixes

Display/Grid contour label size fields are updated correctly when the map scale changes 64318

In previous versions, editing the contours displayed directly from a grid could result in the labels changing relative size.

Mapping - Map Sheets

Initial map grid line and annotation increments are set correctly for dynamic map extents 70453

In previous versions, when Mapping was started with a dynamic extent selected, the map grid lines and border annotation would be set from the data previously displayed, which would more than likely no longer be appropriate.

Map template scale field is editable for dynamic extent in "Fixed Scale" mode 69527

If the 'Fixed Scale' map template mode is selected, the scale for the map should be able to be explicitly set. In previous versions, this field was incorrectly read-only when a dynamic extent was enabled.

Bug Fixes

Bug Fixes

Display well path has ability to select multiple path segments for display. This simplifies the display list greatly as only one well layer can be used rather than multiple well layers each with the same well data and different path segment.

Add support for reading zones from Petrel

Added support for reading zones from Petrel projects.

Display/Wells/Path Segments - fixed logic when well intersects formation multiple times 53013

Changed the logic for displaying path well segments.

- > When displaying well path segment from a selected formation to bottom-hole, the deepest measured depth formation is selected (previous versions would use the shallowest measured depth formation) if multiple formations present
- > When displaying well path segment between formations, then the segment is drawn from the shallowest measured depth formation to the other shallowest measured depth formation (previous versions would use the other deepest measured depth formation) if multiple formations present

Mapping - Wells

Viewing WES plots and then panning, now re-enables the main menus on the mapping window correctly (Santos Only) 57793

When viewing WES plots in mapping, then panning around and exiting the WES plot viewer before exiting the panning action the main mapping window will now have its menu activity correctly restored.

Surface Modeling - Contouring

Replacement connection dialog is displayed when running Contour/Grid 47182 (by cell) task

The connection panel pops up when running a contouring task with a third-party connection and the connection has not been established yet.

Surface Modeling - Exchange

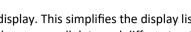
Wells Exchanges now supports Log Curve data 43990

The new data type 'Log Curve' has been added to the Wells Exchange framework. As with all other data types, writing Log Curve data can only be done if both the input and output data sources support reading and writing of the data types, respectively.

Wells Exchange supports the reading of Log Curve data from the following data sources:

- > OpenWorks
- Petrel
- IHS Kingdom
- Paradigm
- > ODM
- DUG Insight

display layer



Enhancements

24190

30474

Bug Fixes

Bug Fixes

Enhancements

- Petrosys-dbMap (PPDM38 data model)
- LAS and DLIS files

And has the ability to write to:

- > OpenWorks
- > Petrel
- Petrosys-dbMap (PPDM38 data model)

The use of Log Curves from Petrosys-dbMap with third-party data sources, reads / writes metadata information about the Log Curves in the database, however the sample data is stored in external log files (LAS / DLIS), that are referenced through the Records Management system within the database.

In addition, Wells Exchange has a preview feature of cataloguing LAS and / or DLIS files into a Petrosys-dbMap (PPDM38 data model) database. Information about the files are entered into the Records Management system and files contents metadata is associated to appropriate Wells in the database. This feature will allow data managers to load their Log Curve files and content metadata into dbMap and utilise the power of dbMap/Web to view, and manage the Log Curve metadata through the Web. With the recent introduction of the new Well Log Viewer in dbMap/Web, users will also be able to visualise the Log Curve sample data in the same browser session.

To use this preview feature a user only needs to choose the File based input within Wells Exchange and select their PetrosysdbMap (PPDM38 data model) database as the output data source and like above for third-party data source the 'Log Curve' data type will become available for selection.

Exchange/Wells Import Wizard menu has been renamed to Exchange/Wells

46621

For menu naming consistency, the existing Exchange/Wells Import Wizard menu items have been renamed to Exchange/Wells.

Surface Modeling - Exchange

Wells Exchange - Fixed an issue with not being able to set formation system values for selected items 72771

A bug has been fixed that was causing the use of the formation mapping list RMB menu option for setting the output formation group to not allow a user to specify a new name by typing in text to the field rather than selecting an existing system using the + button.

Surface Modeling - General Enhancements

Mean and median grid filter added

Mean and Median grid filtering functionality is now available in Surface Modeling through menu item Grid/Processes/Filtering.

Lowest closing contour now supports sealing faults that are not closed

Unclosed sealing faults are now supported in LCC.

Surface Modeling - Gridding Enhancements

Grid outlining performance improved

Grid outlining performance is improved for extremely big grids.

Bug Fixes

15476

73544

Boundary gridding displays error message when not valid data

An error message pops up when boundary gridding fails as a result of not having valid data.

Grid/Create grid allows users to select input point data type (point or line) for GIP, text and Excel data 72382

The gridding of point data from sampled data, text or Excel files offers control over how the input data should be treated for grid estimation process - either as point or line data. The user can set Automatic to have the data processed the same way as in previous versions.

Surface Modeling - Gridding

Grid/Create Grid from shapefile using formula no longer requests attribute to grid 72870

Gridding from shapefile and using FORMULA works correctly without setting up the attribute to grid.

Improved sizing of fault polygons list in gridding 55555

The fault polygons list is now sized dynamically when the dialog is resized.

Grid input data summary dialog now links to appropriate help topic 73368

The input data summary dialog now links to the help topic "Gridding - Create Grid" rather than the "Welcome to Petrosys PRO" page.

Grid smoothing now runs when selected after Kriging 73136

The selected smoothing is applied to output grid when Kriging is used.

Surface Modeling - Volumetrics Enhancements

Use polygons with holes in volumetrics

Volumetrics supports polygons with holes. This will benefit greatly to the lowest closing contour functionality where such polygons are often generated.

Surface Modeling - Volumetrics

Volumetrics thickness reports no longer shows negative thickness 72102

Volumetrics thickness report does not report negative thickness even though the grid z values are negative for better and more precise volume calculations.

Surface Modeling - Workflows/Scripting Enhancements

Pause functionality added to Surface Modeling workflows

Added support for pause workflow functionality. This allows the user to perform some operation outside of the workflow (e.g. to edit generated data, or execute some external operation) and then resume the workflow.

73488

Bug Fixes

Bug Fixes

72397

Tools/DrawMap scripting now insensitive to template dbm layer order

68862

Surface Modeling Tools/DrawMap tasks no longer rely on the layer order of the template dbm file. I.e. changing the layer order in the template dbm file does not affect the Tools/DrawMap task which still generates the correct result.